

Outline


Objectives
What has Happened so Far

IPWG Chiefs - Team

RHT Confederation – Expectations

Engagement and Treaty-based Mapping

Exercising Jurisdiction and Moving Forward



Objectives



What's happened so far?

- January 26, 2017: RHT Chiefs endorse creation of Secretariat.
- December 2018: Funding Committed by CIRNAC and staffing process began
- February 2019: 1st RHT Chiefs approve Interim Working Group.
- May 2019: 2nd RHT Chiefs raise issues of Water, Metis, Algonquin and Williams Treaty Overlapping Claims
- October –November 2019: Community Engagement in four RHT FNs -Shawanaga, Mississauga, Sagamok FN, Garden River.
- September –October 2019: 3rd RHT Chiefs met to deal with water issues with Nawash/Saugeen claim and direct RHTC to develop Protocol Amongst RHTC FN.
- November 2019: 4th RHT Chiefs develop declaration and protocol amongst 21 FNs.
- November 2019: RHTC meets with TEK Elders Group and agree to work together on protecting the Treaty Eco System.

Interim Political Working Group

- Chief Wayne Pamajewan
 Shawanaga First Nation
- Chief Dean Sayers
 Batchewana First Nation
- Chief Scott McLeod
 Nipissing First Nation
- Chief Nelson ToulouseSagamok Anishinaabek
- Angus Toulouse Chief Executive Officer – Mamaweswen - NSTC



RHTC Team





CHERYL RECOLLET Researcher/Facilitator, RHTC

Experience:

- Senior Environmental Communications Analyst-COO.
- Director of Sustainable Development Wahnapitae First Nation.
- Environmental Coordinator Wahnapitae First Nation
- Geospatial Project Manager Anishinabek Nation.


Areas of interest:

- GIS system development and management.
- Informed Decision Making models.
- Effective community engagement.
- Meaningful capacity development.

GIS Background:

- Certificate in Applied Geography LU.
- Honours Bachelors of Arts Degree in Geography LU.
- Honours Bachelors of Arts Degree in Anthropology LU.
- Master of Science Environmental Assessment McGill
- ArcGIS 1: Introduction to GIS ESRI.
- ArcGIS 2: Essential Workflows ESRI.
- ArcGIS 3: Performing Analysis ESRI.
- ArcGIS: Building Geodatabases ESRI.
- ArcGIS: Server

Treaty Confederation Expectations



Common vision and purpose.

Facilitating community education on Rights and Responsibilities.

Feedback/input on RHTC Initiative GIS Mapping of the Treaty area.

RHT Strategy to deal with potential issues and priorities to advance Treaty Based Reconciliation.

Treaty Confederation Expectations



Engagement


- Rebuild nationhood.
- Re-establish relationships.
- Engage with citizens.
- (Elders, Youth, Council).
- Develop Education Packages.
- Facilitate community education/ input/feedback on RHTC Initiative.
- Develop & Create a Research Framework Centre.



Engagement - Outline

Treaty Relations Education for community citizens:

- Introduction why we are here.
- History of the Anishinaabek Govérnance - Pre-Contact
- Since Contact leading up to Treaty
- KHT Treaty Signing
- Treaty Relations -Today
- Treaty annuities Case Update





Treaty Based Mapping



- Monitor the Ecosystem w/in Treaty Territory.
- Create a Resource Development Policy for the Treaty Territory.
- Determine FN understanding of Treaty boundaries for each of their areas.
- To deal with overlapping claims to the same Treaty areas such as Williams Treaty, Algonquin Land Claim and also the encroachment by the Metis Nation.

Assertion



The Robinson Huron Treaty Confederation remains unyielding in our assertion:

- . To manage and protect our inherent rights, sovereign rights and responsibilities as caretakers, protectors and stewards of our Nations' ecosystems and all within it; and
- II. To assert our absolute power and authority to grant permission when and where appropriate about development, exploitation or proposals that we feel will impact our ecosystems, rights and interests; and
- II. To protect our absolute right to make laws in our traditional territories that govern our Nations, our lives and our ecosystem and all who seek to enter our territories for any reason; and
- IV. To maintain our inherent rights to engage, discuss, negotiate and grant permission to any nation or corporation or individual that we feel will enhance any and all opportunities and circumstances for our Nations, within our territories.

...and further to allow said Chiefs and their Tribes the full and free privilege to hunt over the territory now ceded by them and to fish in the waters thereof, they have been in the habit of doing.....

Moving Forward – Community



Chi- Miigwech – Questions!

